

DEPARTMENT OF THE ARMY

CHARLESTON DISTRICT, CORPS OF ENGINEERS 69A HAGOOD AVENUE CHARLESTON, SC 29403

December 5, 2023

Regulatory Division

Mr. Will McGoldrick
South Carolina Department of Transportation
955 Park Street, P.O. Box 191
Columbia, South Carolina 29201
McGoldriWR@scdot.org

Dear Mr. McGoldrick:

This is in response to your request for a delineation concurrence (SAC-2023-01513), received in our office on November 29, 2023, and considered complete on December 5, 2023, for a 11.82-acre site located in the vicinity of US 17A/21, in the City of Yemassee, Hampton and Beaufort Counties, South Carolina, where US 17A/21 crosses over the CSX railroad (Latitude: 32.673842°N, Longitude: 80.858703°W).

The review area is part of an overall project known as 'US 17A/21 Bridge Replacement over the CSX Railroad'. Based on a review of the information you submitted, the delineated boundaries depicted on the attached figures 1 thru 3 of 3 titled "US 17A/21 CSX Bridge Replacement" and dated December 05, 2023, are a reasonable representation of the aquatic resources located onsite.

This information is sufficient for planning and permitting purposes with our office. Unless otherwise requested, no further correspondence will be forthcoming regarding this request.

In all future correspondence, please refer to file number SAC-2023-01513. A copy of this letter is forwarded to State and/or Federal agencies for their information. If you have any questions, please contact Ivan W. Fannin, Project Manager, at (843) 329-8134, or by email at Ivan.Fannin@usace.army.mil.

Sincerely,

Ivan W. Fannin Project Manager

Enclosures:

- Delineated Features, Figures 1 thru 3 of 3

Electronic Copies Furnished:

- SC DHEC - Bureau of Water WQCWetlands@dhec.sc.gov

- SC DHEC OCRM
- OCRMPermitting@dhec.sc.gov

 Asha Wallace
 Civil Engineering Consulting Services
 wallacea@cecsinc.com

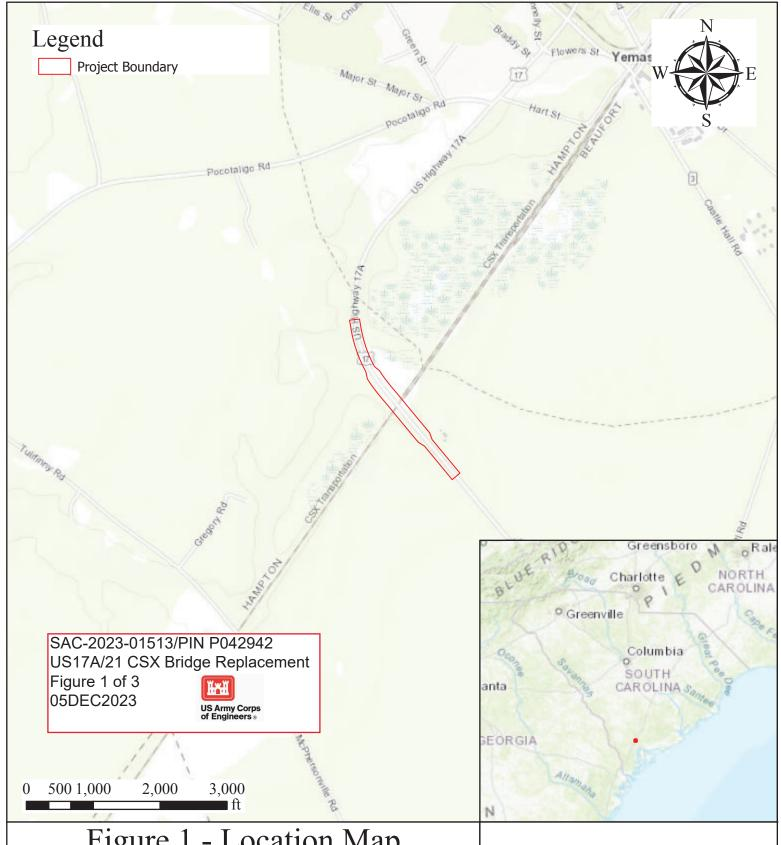


Figure 1 - Location Map

Author: ARW

Project Name: US 17A/US 21 CSX Emergency Bridge Replacement

PIN: P042942 Acreage: 11.82

County: Beaufort, Hampton

State: South Carolina Date: 11/21/2023



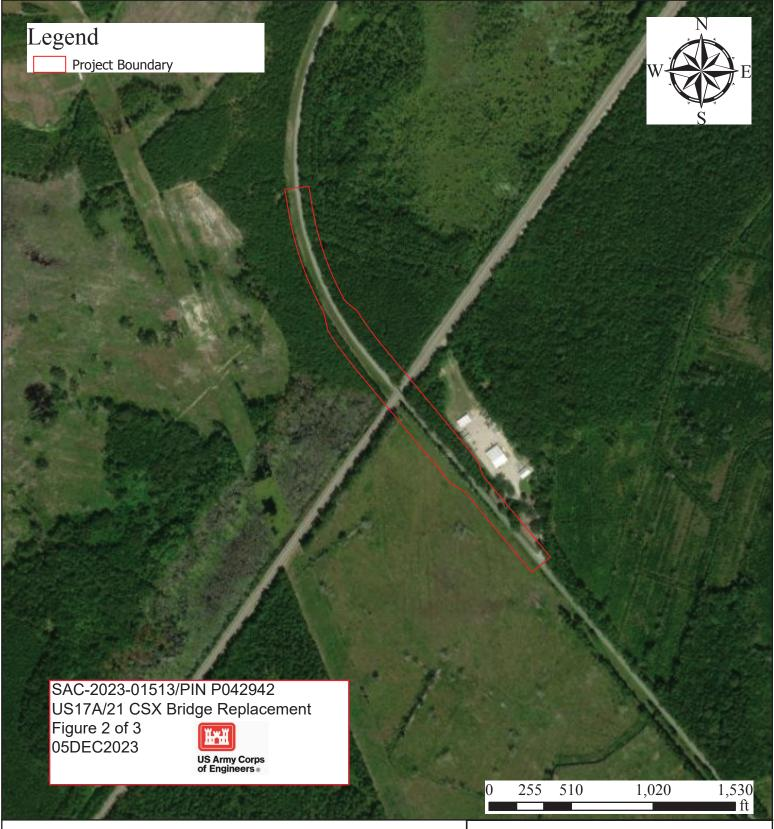


Figure 2 - Aerial Photo Map

Author: ARW

Project Name: US 17A/US 21 CSX Emergency Bridge Replacement

PIN: P042942 Acreage: 11.82

County: Beaufort Hampton

State: South Carolina Date: 11/21/2023



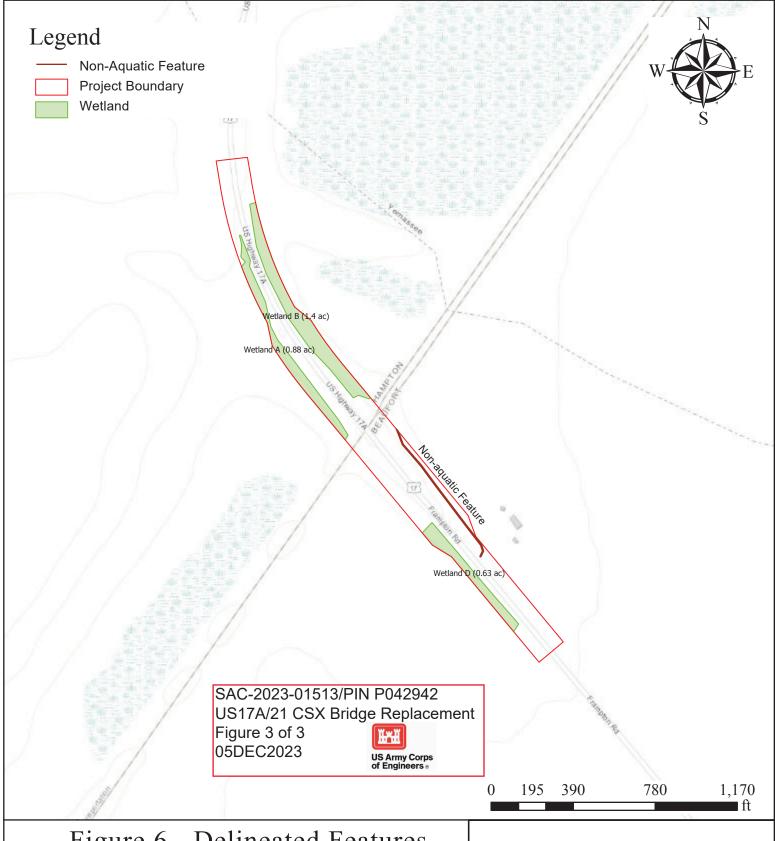


Figure 6 - Delineated Features

Author: ARW

Project Name: US 17A/US 21 CSX Emergency Bridge Replacement

PIN: P042942 Acreage: 11.82

County: Beaufort Hampton

State: South Carolina Date:11/21/2023

